

## Job Accessibility in Southwest Baltimore

URSP 688L – Planning Technology, Fall 2015

Presented by Derek Lombardi

with acknowledgements to... Tanya Allen, Peter Cunningham, and Anusree Nair



# Project Objectives

- Develop an understanding of the employment challenges and opportunities facing the residents of the Southwest Partnership area...
  - Mobility
  - Wage/Experience 'Fit'
- Convey these findings visually via maps and figures




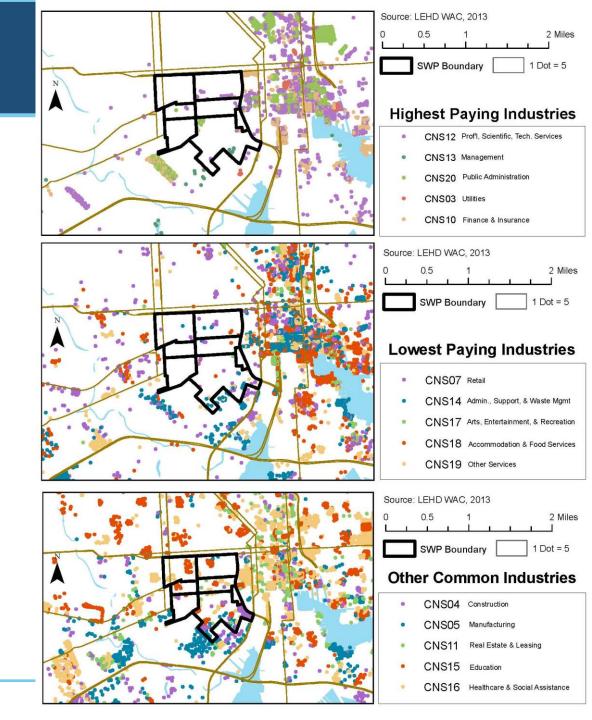
Photo Credit: www.findmuralist.com

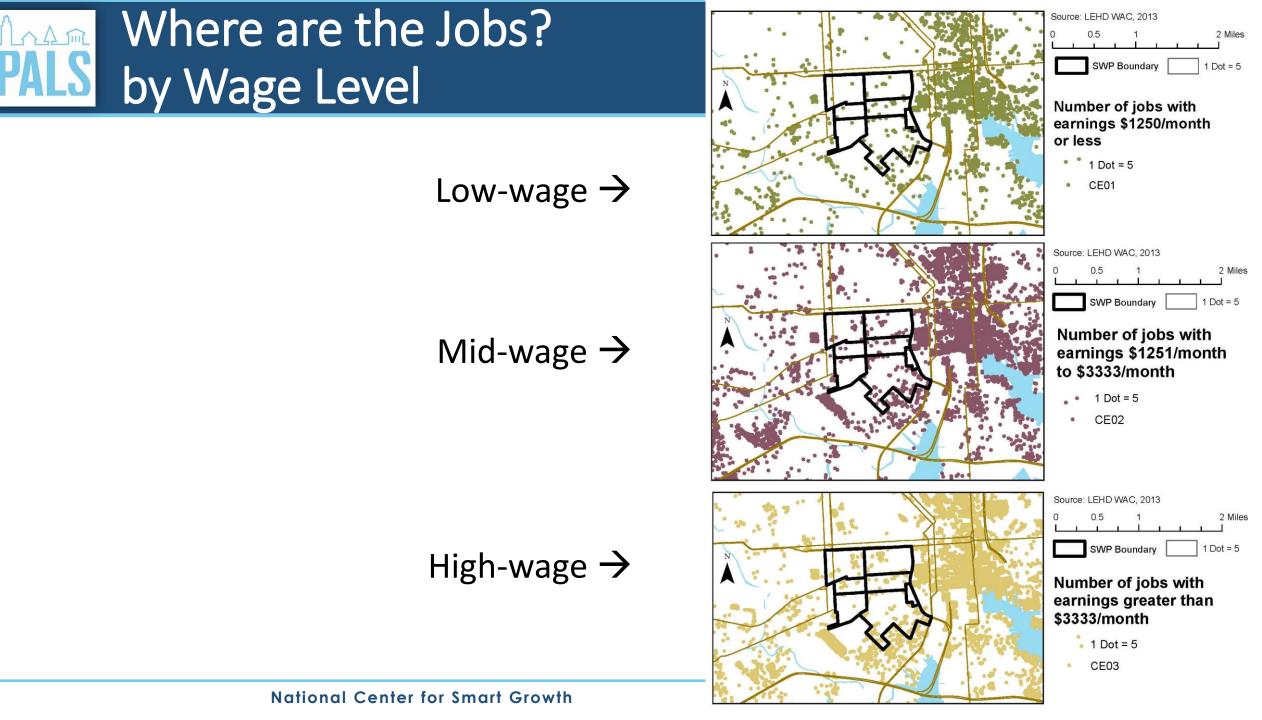
# **PALS** Research Questions

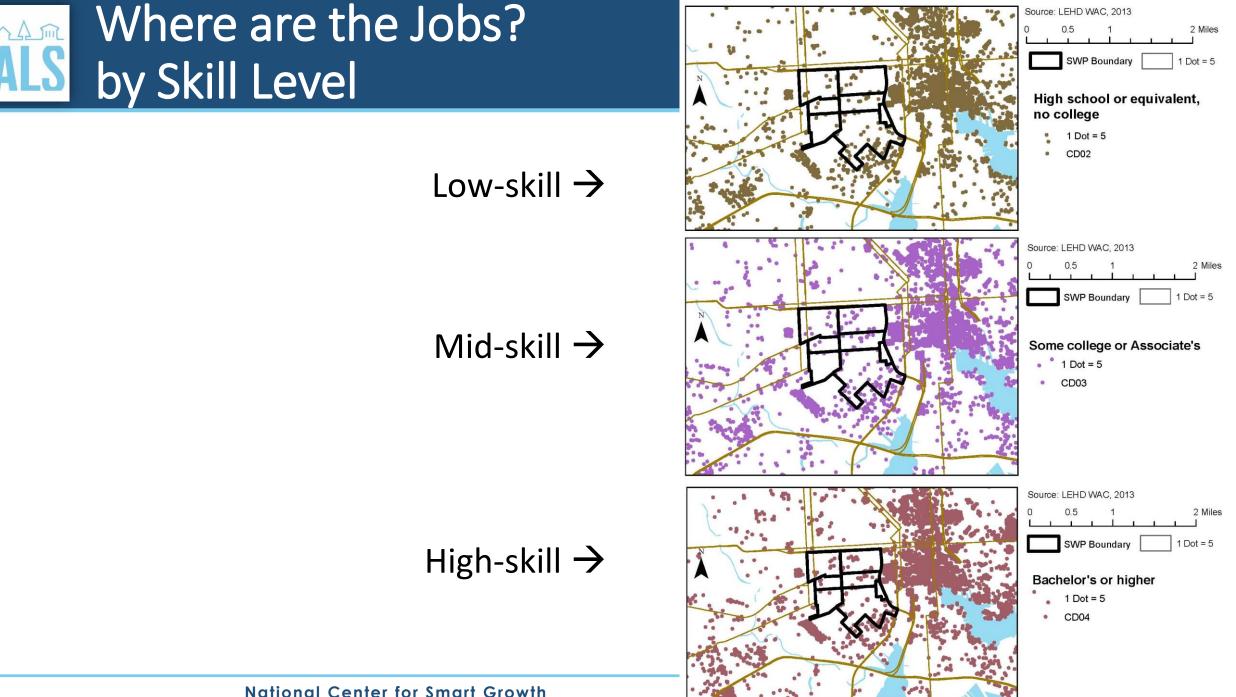
- Where are the jobs, and what types of jobs are they?
  - by sector, education level, wage level
- What kinds of jobs do SWP residents currently hold?
  - Do they offer competitive wages?
- What transportation options are available to SWP residents?
  - Roads, transit, etc.
  - What transportation options do they use to get to work?
  - How long does it take them to get there?
- What job opportunities are available to households without cars?

#### Where are the Jobs? by Industry

- Higher concentration of high and low paying industries in areas *adjacent* to Southwest than *within* it
- Dense clusters *in* SWP match known job centers (educational, healthcare, retail, manufacturing institutions and facilities)

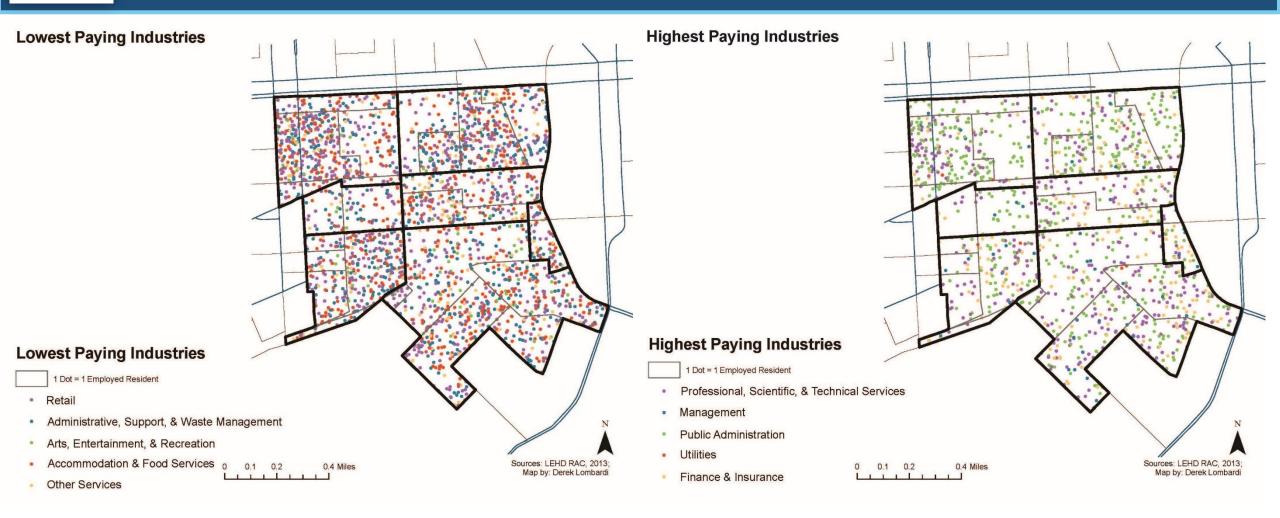






National Center for Smart Growth

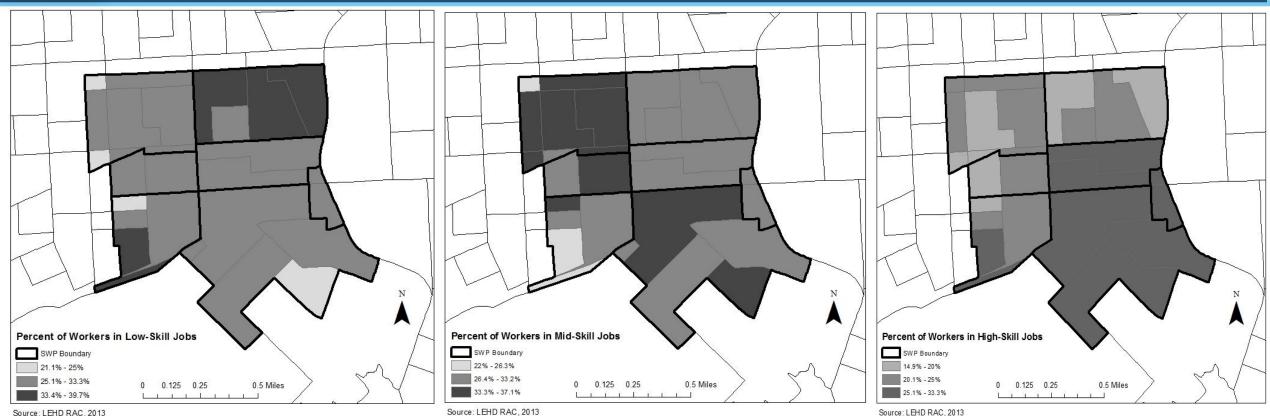
## Where do residents work?



Jobs in the industries with lower median salaries are more common for SWP residents

National Center for Smart Growth | The University of Maryland, College Park

### What skills do their jobs require?

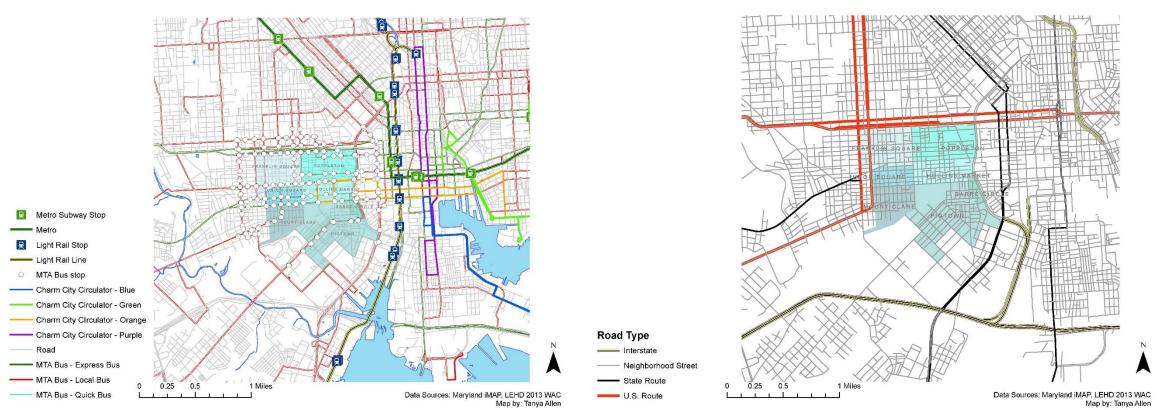


Source: LEHD RAC, 2013

Low-skill workers are most well-represented in... Poppleton and Mount Clare Mid-skill positions are most well-represented in... Franklin Sq, Union Sq, Pigtown High-skill workers are most well-represented in... Barre Cir, Pigtown, Hollins, Mt. Clare

### How does transportation play a role?

Transit Network - Southwest Baltimore

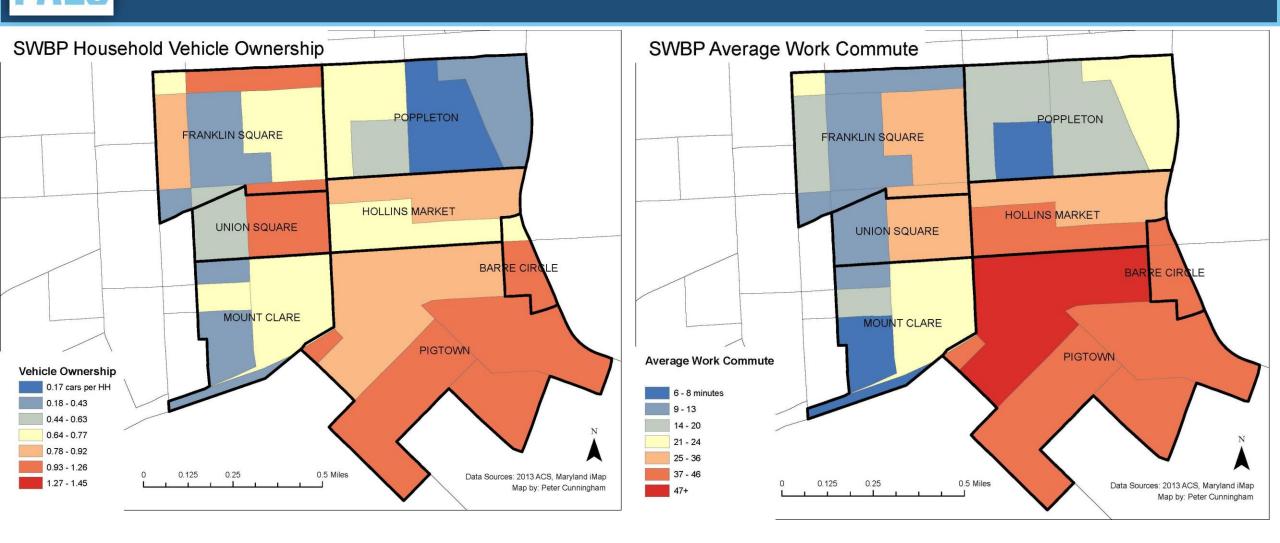


Road Network - Southwest Baltimore

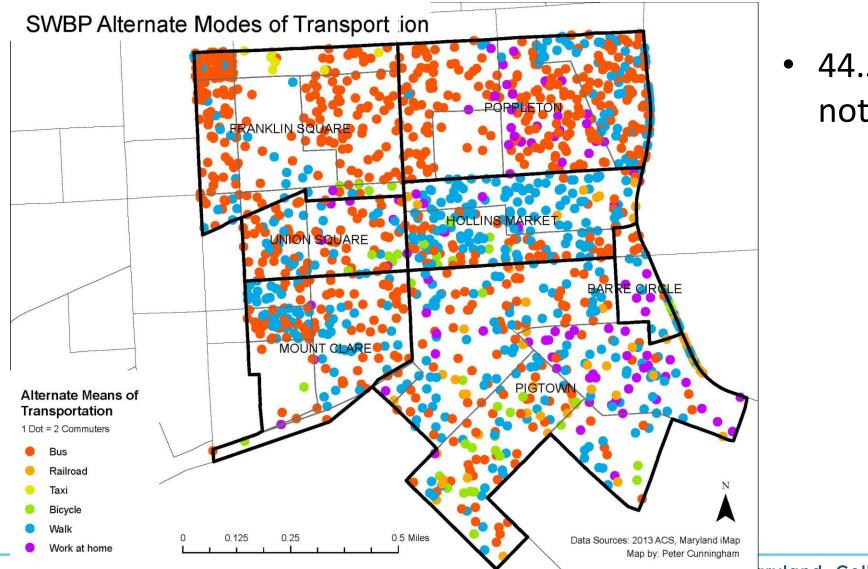
- Strengths: dense / walkable street grid; access to major arteries; ¼ mile MTA Transit stop access; connections to Downtown and light rail/Metro service
- Weaknesses: southern area has street network gaps, impassable areas, limited north-south travel options; infrequent and unreliable bus service

National Center for Smart Growth | The University of Maryland, College Park

#### Vehicle owners may be driving far to work



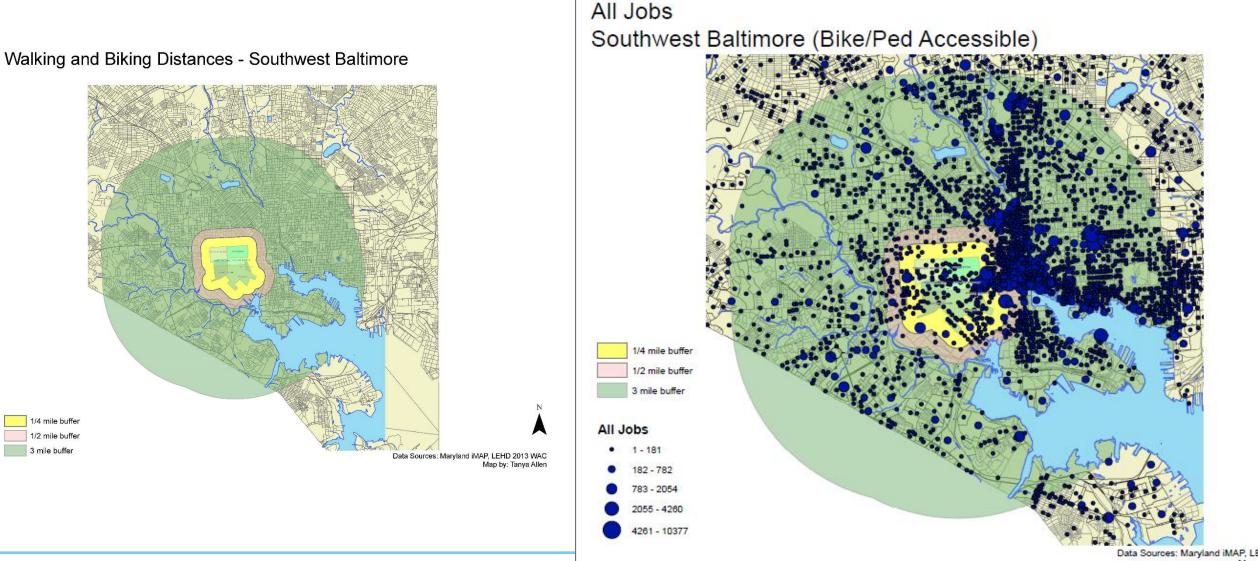
### How do non-auto commuters travel?



 44.5 % of households do not have a car

aryland, College Park

# Are jobs accessible by foot/bike?



National Center for Smart Growth

# **Discussion of Final Results**

- Many jobs and job types available *nearby*, but not many concentrated within SWP
- More SWP residents working in low paying industries rather than high paying industries
  - ...despite the physical proximity of well-paying jobs

	Distance					
Type of Job	Within ¼ mile (walk)	%	Within ½ mile (walk)	%	Within 3 miles (bike)	%
Total Jobs	30,137		46,792		228,854	
By Wage						
Total Reported	30,137		46,792		228,854	
\$1,250 or less/month	3,266	10.8%	4,966	10.6%	28,532	12.5%
\$1,250 to \$3,333/month	8,787	29.2%	15,212	32.5%	74,987	32.8%
\$3,333 or more/month	18,084	60.0%	26,614	56.9%	125,335	54.8%
By Education Level						
Total Reported	24,663		38,561		183,946	
High School or Less	7,199	29.2%	11,952	31.0%	61,390	33.4%
Some College (Associates)	7,470	30.3%	12,071	31.3%	57,527	31.3%
Bachelors or Higher	9,994	40.5%	14,538	37.7%	65,029	35.4%

## Other Findings and Conclusions

- SWP area residents have to 'outsource' themselves to other areas
- Job options are constrained to some degree by access to transportation
- The area may be poised to capitalize on the growing interest in walkable, transit-oriented environments

Southwest Baltimore is a central, well-connected area where transit improvements, economic development, workforce development, and attracting new residents can have a big impact

# What do residents earn?



However, workers of all earnings brackets are relatively evenly distributed

National Center for Smart Growth | The University of Maryland, College Park